

Parlier













Founded in 1921

The city of Parlier is nestled in the heart of the fertile San Joaquin Valley and is home to over 14,000 residents. Since its inception as an agricultural community, it has transitioned into a growing, diversified economy. Parlier is ideally situated in Central California, in close proximity to major highway transportation corridors such as Highway 99 and Interstate 5. BNSF Railway and Union Pacific rail spurs are also nearby, in addition to an international air terminal for the shipment of goods to most of the western region of the United States within three days.

Parlier is responding to today's industry and business needs by expanding and diversifying its economic base. A combination of public and private financing is under development for construction of several new housing projects, restoration of the downtown area, and development of the Parlier Industrial Park. From establishing low tax rates and low cost utilities to fostering an affordable real estate market, the City of Parlier will continue its commitment to providing infrastructure and quality services that in turn create a favorable business climate.





Job Training and Placement Services

County of Fresno Department of Social Services (DSS)

• Provides programs to ensure that individuals and families will be safe, self sufficient, healthy, out of trouble at home, in school or at work

New Employment Opportunities (NEO) Program

A DSS subsidized employment program giving CalWORKs participants work experience that enables them to transition into unsubsidized fulltime employment

Fresno Area Workforce Investment Board (WIB)

- Provides specialized job training and placement services California Employment Development Department (EDD)
- Provides job placement, training, and labor market information

Connectivity

Through collaboration efforts with the Parlier Unified School District, the City of Parlier is pleased to offer fiber optic connectivity capabilities to local businesses. This connectivity capability is a business essential in today's information-based economy. Access to high-speed wireless connectivity is also available throughout the City of Parlier.

Major Employers

Employer	Employees
Parlier Unified School District	403

Parlier Unified School District	403
Sunwest Fruit Company	274
University of California Davis Kearney Agricultural Center	130-200
Maxco Suppy Co.	130
United Health Centers of the San Joaquin Valley	107
USDA-Agriculture Research Center Parlier	104
R-N Market	60
Dennis Kurkokawas-grapes	60
U-Save Market	35

Contact

Contact:	Israel Lara - Interim City Manager
Phone Number:	(559) 646-3545 Ext. 228
E-mail:	ilara@parlier.ca.us
Website:	www.parlier.ca.us







www.ftz226.co.merced.ca.us

Energy Supply & Utilities

Electricity Supplier Pacific Gas & Electric (800) 743-5000

Natural Gas Supplier Pacific Gas & Electric (800) 743-5000 Southern California Gas (800) 427-2200

Telephone Service (800) 891-1800

Water System Supplier City of Parlier (559) 646-3545 Maximum Pumping Capacity 7.6 MGD Avg. Daily Use 1.35 MGD

Sewer System Service City of Parlier ((559) 646-3545

Wastewater Plant Type Secondary Treatment Facility (559) 897-6500 Capacity 2.0 MGD Peak Load 2.0 MGD

Services

Police Service Parlier Police Department (559) 646-6600

Fire Service

Fresno County Fire Protection District & **Parlier Volunteer Firefighters** (559) 493-4300

Additional Services American Ambulance

Parlier Industrial Park

Available land: ± 38 acres Mendocino south of Manning Avenue Parlier, CA 93648

Hiring Incentives (Local, State, Federal)

- New Employment Opportunities (NEO) Program (Short-Term Wage Reimbursement - Local Program)
- Work Experience (WorkEx) Program (Local OJT Employer Assistance)
- New Employment Credit (NEC) Program (State Wage-Based Tax Credit)
- Work Opportunity Tax Credit (WOTC) Program (Federal Tax Credit for Hiring From Target Group)

Local Loan & Utility Incentives

- Recycling Market Development Zone (Loan Program & Permitting Assistance)
- PG&E Economic Development Rate (Enhanced Rate for Qualifying Businesses)

State Tax & Investment Incentives

- California Competes Credit (Income Tax Credit)
- Manufacturing Equipment Sales & Use Tax Exemption (Sales Tax Relief on Qualifying Manufacturing and Related Equipment)
- Research & Development (R&D) Credit (Income Tax Credit on Qualified Research Expenses)
- Employment Training Panel (EPT Reimbursement for Customized Employee Training)

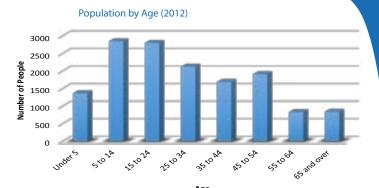
Federal Tax & Loan Incentives

- Foreign Trade Zone (FTZ Customs and Excise Tax Exemption)
- Industrial Development Bond (IDB) Financing Program (Loans for Manufacturing and Processing Companies)
- HUBZone (Historically Underutilized Business Zone Assistance with Federal Contract Procurement)

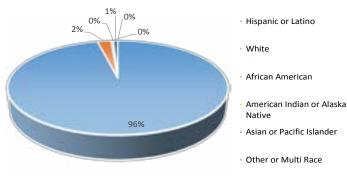
Development Financing

- California Infrastructure and Economic Development Bank
- Rural Economic Development Infrastructure Progrsm (REDIP State Grants and Loans Program)
- Valley Small Business Development Corporation (VSBDC State Loan Guarantee Program, among varied additional loan programs)
- Taxable Industrial Revenue Development Bonds (as allowed by State and Federal Law)
- Economic Development Administration (Federal Grants & Loans)
- U.S. Department of Housing & Urban Development (Grants & Loans)
- Small Business Administration (7a Loan Guarantee Program, locally administered by Valley Small Business Development Corporation)
- CEN-CAL Financial Group (540 Loan Program and Micro-Revolving Loan Program)
- USDA (Federal Grants & Loans)

Demographics



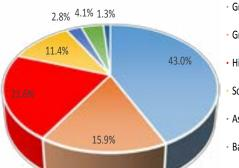








Educational Attainment (2012) Population 25+



Grades K-8

Grades 9-12 High School Graduate

Some College, No Degree

Associate's Degree

Bachelor's Degree

Graduate or Professional Degree

Source: US Census Bureau-AmericanFactFinder (Community Facts)

Transportation

Major Roads

HWY 180 is about 2 miles north HWY 99 is about 9 miles west HWY 41 is about 15 miles west Interstate 5 is about 62 miles west

Rail Services

Freight

San Joaquin Valley Railroad Burlington Northern Santa Fe located in Fresno Union Pacific located in Fresno

Passenger

Service is provided by Amtrak in Fresno

Bus Services

Fresno County Rural Transit Agency Greyhound located in Fresno Orange Belt Stages

Airport

Reedley Municipal Airport is about 10 miles southeast Fresno Yosemite International Airport is about 20 miles northwest, offering both passenger and freight service to major markets Fresno Chandler Executive Airport is about 20 miles northwest

Port Facility

Port of Stockton located 130 miles northwest via I-5 north Port of Oakland located 160 miles northwest via I-5 north

Port of Entry

U.S. Customs Office located at 5177 E. Clinton Way, Fresno, CA 93727

Education

Universities

California State University, Fresno Fresno Pacific University University of California, Merced National University University of Phoenix

Community Colleges

West Hills Community College Fresno City College Reedley College College of the Sequoias California Christian College Willow International Community College

Vocational Schools

Alliant International University
DeVry University
Fresno Institute of Technology
ITT Tech
Heald College Schools of Business and Technology
San Joaquin College of Law

Parlier Unified School District

High Schools: 1 Charter Schools: 1 Elementary Schools: 4 Home Schools: 1

Grades K-12 Enrollment

2010-11 = 3,215 2011-12 = 3,318 2012-13 = 3,320 2013-14 = 3,363

Source: CA Department of Education, Dataquest

Governmen

Armando Lopez - Mayor

Raul Villanueva - Mayor Pro Tem

Juan Montaño - Council Member

Diana Maldonado - Council Member

Yolanda Padilla - Council Member

Israel Lara - Interim City Manager

Encarnacion "Shun" Patlan - Community Development Director

Dorothy Garza - City Clerk

Judy Case - District 4, County Board of Supervisors

City Hall

1100 E. Parlier Ave • Parlier, CA 93648 • (559) 646-3545 • www.parlier.ca.us



For more information, contact: